## **SYG VENUES**

## THE ALLEY

Address: 43 Queen St, Warragul (approx. 15 minutes from LP) Directions:

- Come into Warragul on Princes Hwy (which becomes Queen St).
- The Alley is on the left hand side, near the Corner of Napier St, about 4km from Lardner Tk.

Emergency Assembly Point: Outside the front of the venue

#### **BURKE ST PARK**

Address: Burke Street, Warragul (approx. 15 minutes from LP) Directions:

Next to Warrgual Gardens Caravan Park

Emergency Assembly Point: Warrgual Tennis Courts

#### **BELLBIRD PARK**

Address: Settlement Rd, Drouin (approx. 15 minutes from LP) Directions:

- In Drouin, turn onto Main South Rd (the second roundabout on Princes Way coming from Warragul).
- Turn right into Porter PI (left if you have come via Lardner Rd).
- Turn left into Lampard Rd (straight away). Follow this to its end, you will see the Soccer fields on your right, & around the bend, in Settlement Rd, the Football Oval & Indoor Sports Stadium.

Emergency Assembly Point: Oval on southern side of indoor stadium

#### **CHAIRO CHRISTIAN SCHOOL**

Address: Balfour Rd, Drouin (approx. 15 minutes from LP) Directions:

- Coming into Drouin from Warragul on Princes Hwy, turn left at Balfour Rd (about 2km from Lardner Tk)
- Chairo Christian School is on the right-hand side after about 800m.

Emergency Assembly Point: Oval on the eastern side of the indoor stadium

#### **DROUIN SECONDARY COLLEGE**

Address: Main South Rd, Drouin (approx. 10 minutes from LP) Directions:

- If coming from Lardner Park turn left onto Burnt Store Rd, then continue straight ahead at the Lardner's Tk intersection.
- In Drouin, turn onto Main Sth Rd. Follow this around until you come to Drouin Secondary College. on left.

Emergency Assembly Point: Oval on the southern side of the asphalt courts

#### **GEOFF WATT ATHELICS TRACK**

Address: Burke Street, Warragul (approx. 15 minutes from LP) Directions:

• Next to Warrgual Gardens Caravan Park

Emergency Assembly Point: Warrgual Tennis Courts

#### **GIPPSLAND REGIONAL INDOOR CRICKET CENTRE, MOE**

Address: Vale St, Moe (approx. 35 minutes from LP) Directions:

- Head eastbound on Princes Fwy from Warragul. Take Moe exit off the Fwy & head down Lloyd St.
- Turn right onto Wirraway Street and then turn left onto Vale Street

Emergency Assembly Point: Ted Summerton Reserve

#### LARDNER PARK

Address: Burnt Store Rd, Lardner Facilities: Baw Baw Pavilion, Toilets, Showers Directions:

- Get off Princes Freeway at the C102 Warragul Lardner Park exit.
- Turn left onto Princes Hwy, after about 500m, turn right onto Lardner Tk.
- Follow this for about 7.5km, & turn right onto Burnt Store Rd.

LARDNER PARK IS ON THE RIGHT-HAND SIDE. PLEASE USE GATE 1 TO ENTER.

#### LOGAN PARK (WARRAGUL HARNESS RACING CENTRE)

Address: 66 Galloway Street, Warragul Directions:

- Enter through the gate on Galloway Street, after turning from Alfred Street.
- AFL will be played on the football oval.
- Do not enter the harness track.

Emergency Assembly Point: Grass Car Park area on the southern side of the harness track

#### **MARIST SION COLLEGE**

Address: 165 Burke St, Warragul (approx. 15 minutes from LP) Directions:

• From Lardner Park, Marist Sion College is on the right Burke St.

Emergency Assembly Point: Football Oval

#### **STADIUM 34, MOE**

Address: 34 Bell St, Moe (approx. 35 minutes from LP) Directions:

- Head eastbound on Princes Fwy from Warragul. Take Moe exit off the Fwy & head down Lloyd St.
- Turn left over the train line opposite the Primary School & turn right into Waterloo Rd.
- Turn left at the roundabout down Saviges Rd & then turn right into Bell St.

Emergency Assembly Point: Vacant Land next door at 32 Bell Street

#### ST. PAULS ANGLICAN GRAMMAR SCHOOL

Address: Bowen St, Warragul (approx. 15 minutes from LP) Directions:

- Head north out of Warragul on Victoria St.
- About 1.5km from the centre of Warragul, at the roundabout turn into Sutton St.
- Head for the large stadium for Basketball

Emergency Assembly Point: Oval on the northern side of the synthetic courts

#### WARRAGUL BADMINTON CENTRE

#### Please wear non-marking clean shoes

Address: Galloway St, Warragul (approx. 15 minutes from LP) Directions:

- In Warragul, turn onto Howitt St.
- Turn right at Alfred St & then right again at Galloway St. Club is on corner.

Emergency Assembly Point: Outside the front of the venue

#### THE WARRAGUL CLUB

#### This venue is for over 18's only!

Address: Victoria St, Warragul (approx. 15 minutes from LP) Directions:

- Get into the centre of Warragul & onto Victoria St.
- The Warragul Club is on the left hand side of the Rd as you head out of Warragul, just past Macca's.

Enter through the main doors & say you are from State Youth Games.

Emergency Assembly Point: OUTSIDE THE FRONT OF THE VENUE

#### WARRAGUL LAWN BOWLS

Address: Anderson St, Warragul (approx. 15 minutes from LP) Directions:

• From Burke St in Warragul, turn left onto Howitt St, then left onto Alfred St. Before going over the rail bridge, slip left onto Anderson St. Please note that Anderson St is one way, & cannot be accessed directly from Burke St.

Emergency Assembly Point: Outside the front of the venue on Anderson Street

#### WARRAGUL LEISURE CENTRE

Address: Burke St, Warragul (approx. 15 minutes from LP) Directions:

• Warragul Leisure Centre is on Burke St, about 4.5km from Lardner Tk on the right, or about 500m from Howitt St on the left.

Emergency Assembly Point: Soccer field on the southern side of tennis courts across the road

#### WARRAGUL NETBALL COURTS

Address: Burke St, Warragul (approx. 15 minutes from LP) Directions:

• The Warragul Netball Courts are on Burke St, about 3.5km from Lardner Tk on the left, or about 1km from Howitt St on the right.

Emergency Assembly Point: Soccer field across the road

#### WARRAGUL REGIONAL COLLEGE

Address: Burke St, Warragul (approx. 15 minutes from LP) Directions:

- Enter the college off Burke St & travel up the long driveway up the hill;
  - $\circ$   $\;$  The stadium is located near the turning area at the end.
  - To access the asphalt courts and Macaulay Field, from the carpark, walk past the stadium, then head south across the basketball court towards the play equipment. OR ENTER THE WILLS STREET ENTRANCE.
  - To assess the lower oval, park on the side of Burke Street or park near the stadium and walk down the hill.

**Emergency Assembly Point:** Asphalt car park from the Burke Street drive away.

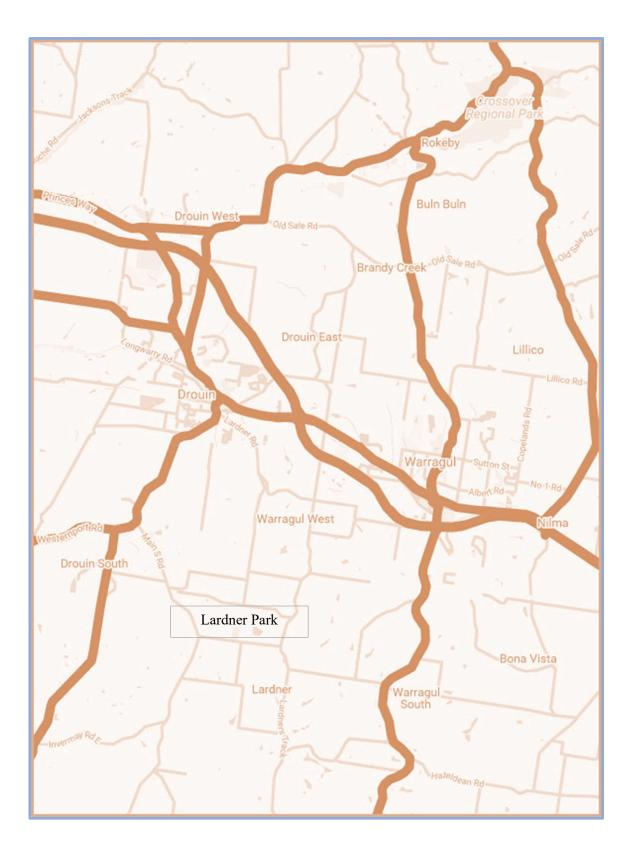


## **MAP 1 LARDNER PARK**



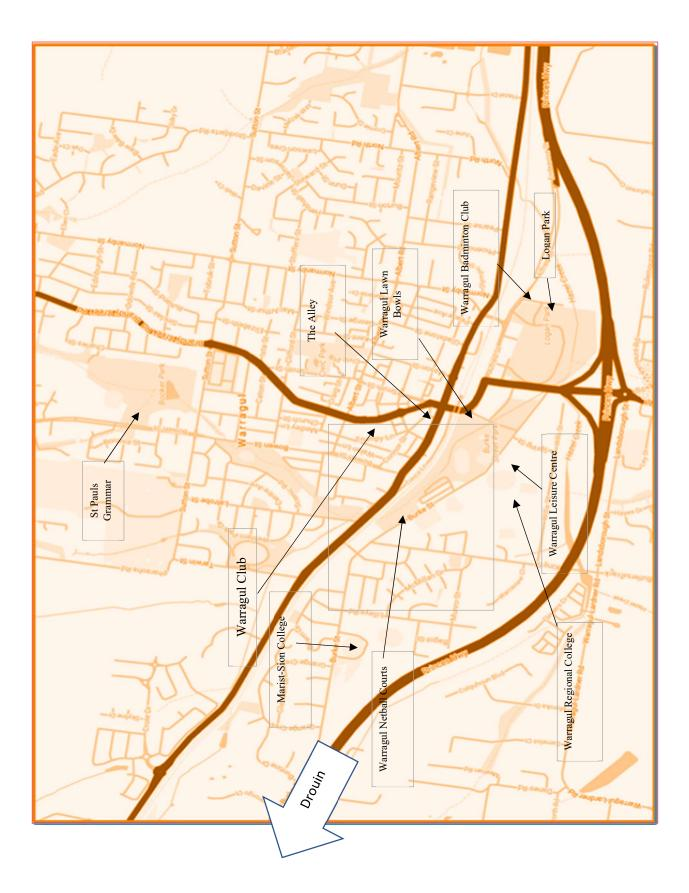
#### **MAP 2 BAW BAW SHIRE**

# PLEASE NOTE THAT DIRECTIONS IN GETTING TO EACH VENUE ARE PROVIDED IN THE VENUES SECTION.

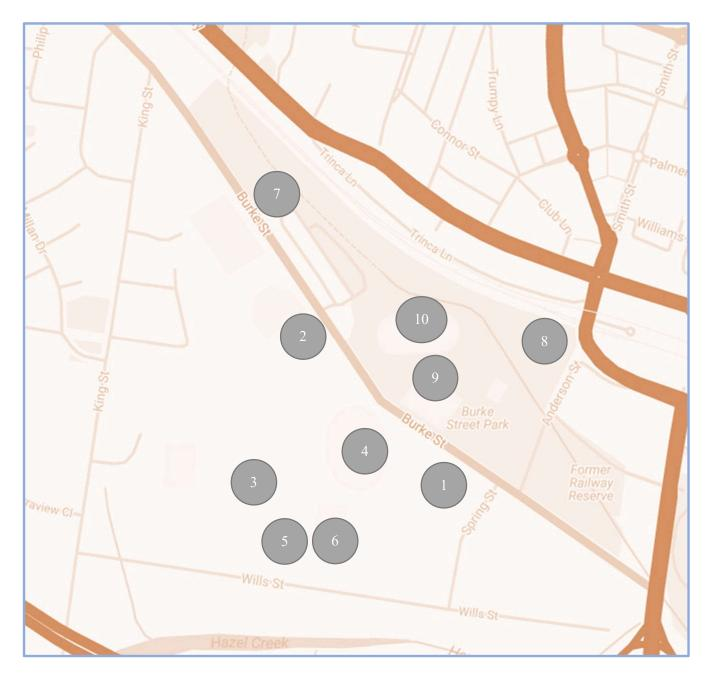




## **MAP 4 WARRAGUL**



#### **MAP 5 BURKE ST**



- 1. Warragul Leisure Centre
- 2. Warragul Regional College Entrance
- 3. Warragul Regional College Stadium (Dodgeball)
- 4. Warragul Regional College Lower Oval (Ultimate Frisbee)
- 5. Warragul Regional College Asphalt Courts via Wills St
- 6. Warragul Regional College Macauley Field via Wills St (Ultimate Frisbee)
- 7. Warragul Netball Courts
- 8. Warragul Lawn Bowls
- 9. Warragul Tennis Courts
- 10. Geoff Watt Athletics Track (Touch Football & Ultimate Frisbee)

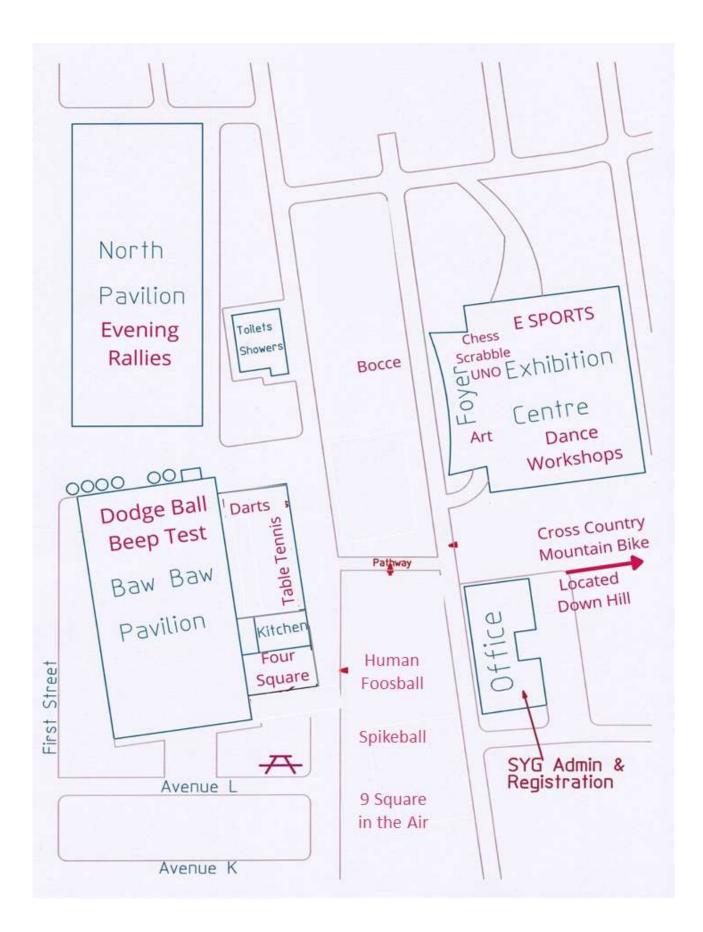
## MAP 6 WARRAGUL REGIONAL COLLEGE



## **MAP 7 LARDNER PARK**



## **MAP 8 LARDNER PARK- SPORTS**



## **MAP 9 LARDNER PARK- CROSS COUNTRY & MOUNTAIN BIKE**

